
NAVIGATING BIA SYSTEMS: TRIBAL REALTY STAFF



TAAMS (Trust Asset & Accounting Management Systems) NEPA Tracking System (Environmental) AVIS – Appraisal Services System





BUREAU OF INDIAN AFFAIRS

Username: *	
Password *	
Login	
Change Password	Forgot Password

TAAMS will be unavailable this weekend between the hours of 11:30 p.m. CST on Saturday to 9:00 a.m. CST on Sunday due to routine maintenance.

TAAMS expires after 15 minutes of inactivity. Please save your work. Passwords will expire every 60 days. If your user ID is inactive for 60 days, your TAAMS access will be suspended and you may need to request your TAAMS access again via the Identity Information System.



Welcome to the new TAAMS software! If the TAAMS application is on the far right of your computer screen, please click here and follow the steps.

WARNING TO USERS OF THIS SYSTEM - This computer system, including all related equipment, networks, and network devices (including Internet access), is provided by the Department of the Interior (DOI) in accordance with the agency policy for official use and limited personal use. All agency computer systems may be monitored for all lawful purposes, including but not limited to, ensuring that use is authorized, for management of the system, to facilitate protection against unauthorized access, and to verify security procedures, survivability and operational security. Any information on this computer system may be examined, recorded, copied and used for authorized purposes at any time. All information, including personal information, placed or sent over this system may be monitored, and users of this system are reminded that such monitoring does occur. Therefore, there should be no expectation of privacy with respect to use of this system. By logging into this agency computer system, you acknowledge and consent to the monitoring of this system. Evidence of your use, authorized or unauthorized, collected during monitoring may be used for civil, criminal, administrative, or other adverse action. Unauthorized or illegal use may subject you to prosecution.

- Land Buy-Back for Tribal Nations
- Trust Land Consolidation
- Indian Land Consolidation
- Realty Proposal
- Name and Address
- Osage
- Probate
- Realty Documents
- Business Lease
- Forestry Document
- Mineral Agreement
- Mineral Lease
- Range Document
- Receivable Document
- Right Of Way Document
- Surface Document
- Reminders Query
- Reports
- System Maintenance



To begin, please select a module from the navigation panel to the left

Huron Ponca Yakama ene Catawba hoctay Koniag Shawnee herokee Apache saw Fond-I Caddo oeur planter llegan Alabar Wyandotte nanche andreau River nucacl **3**lackfeet B ouchatta Caliata

REALTY DOCUMENTS > SURFACE DOCUMENT

TAAMS Modules 4 Acquisition & Disposal Imaging / Workflow Improvement Invoicing / Funds / Payments Land Buy-Back for Tribal Nations Trust Land Consolidation Indian Land Consolidation Realty Proposal Name and Address Osage Probate Realty Documents Reminders Query

Reports

Title Tract
 TSR Request
 NIIMS Interface
 Data Analytics

System Maintenance
 Title Documents

☆ > Search Document: Search - Surface Document Land Area: * ID Number: Contract Type: Modification Date: ٥ 1 Contract Date: Expiry Date: 0 Approval Date: ۵ Name: Search Cancel

🌏 😎 TAAMS									Q Welcome	JYATESFR	Revision #Mo	oney Record Phas	e 2 TAAMSTRN	Change Pass	word Update	Email Address	<u>Help</u> <u>Not</u>	<u>ces Maintenance Lo</u>	<u>ogout</u>
Viodules	A 🔒	> Search	> Surface Do	ocument: 930 420	0432817 -													Save Cancel	Exit
Acquisition & Disposal																			
Imaging / Workflow	G	General*	Proposals	Tract Legal	Tract Owners	Redirect	Tract Rates	Payments	Reminders	Events	Remarks	Compliance	Appraisals	Approval	Defects	Recordation	N X-Ref	Images	
Improvement	R	leports	Print			1)		da a				Also.							
Invoicing / Funds / Payments	C	Contract Ide	entification																
Land Buy-Back for Tribal Nations		Land Are	ea: 930 - OSA(GE			Do	ocument ID: 420	0432817										
Trust Land Consolidation	*Cor	ntract Type		ZING LEASE		-	Contract Nun				*D	ocument: * 01 -	PENDING	-					
Indian Land Consolidation																			
Realty Proposal	Con	tractors																	
Name and Address		Lessee	Permittee	Assignee	Contractor Pu	rchaser													
Sage		ow Filters													Ad	d Remove	Drimany	Open Name & Addr	
Probate		imary	(1011)	14 <4		25 🗸		Na	ame			Billing	hare		Au	Contract Sha	()	Open Name & Add	635
Realty Documents		mary			10							Dining c	ilaro		1.00000000	Contract Sila	le	1.0000	00000
Reminders Query		tract Dates																	
Reports						т. (TT.										
System Maintenance				09/01/2023	0	Term:	3		Term Typ	De: Y - YEAR	R(S) 👻								
Title Documents			tiation Date:]	•	proval Date:													
Title Tract	Beć	ginning/Eπ	ective Date:	09/01/2023	*Ending/Exp	iration Date:	08/31/2026	Closure/	Cancellation Da	te:	Ö	Modification Da	le:						
TSR Request	Area	a		*Bondin	g	Advertis	ement		Lease Ownersh	ip Type									
NIIMS Interface		Total Docu	ment Acres: 10	60 000 (See Re	narks)														
Data Analytics	Tota	al Documer	nt Hectares: 64	1000	ided 🔘 Bond Wai	Number ved			Tribal										
						ltem			Allotted										
						Date	·[0	Both										
	Reco	ording Stat	tus																
		corded On eived Date		Orig. Ret. Dat Imaged Dat	e: e:	Imaged Pag Imaged Numb	jes: 0 per:												
																		Save Cancel	Exit

General*	Proposals	Tract Legal	Tract Owners	Redirect	Tract Rates	Payments	Reminders	Events	Remarks	Compliance	Appraisals	Approval	Defects	Recordation	X-Ref	Images
Reports	Print															
Tract Legal	l.															
Total # Tracts:	1 Tot	al Document Acre	e s: 1 60.000													
Show Filters	(1 of 1)	ान <न	1 1	25 🗸										Add Tract	Remove T	Related Actions
Tract #			Tract Name			Acr	es			Resource				Active Tract		
	16								160	.000 S - SURFA	CE ONLY		٢	/es		
Document	Legal Descrip	otion														
Show Filters	(1 of 1)	14 <4	1 (>> (>)	25 🗸											Mo	dify Legal Descriptions
Survey Syste	em Identificat	ion				Desci	ription			Acreage	1	State		Coun	ty	
TRS: 025.001	N 004.00E 9					SE					160.000	OKLAHOMA (OK	()	OSAG	GE (113)	
																Save Cancel Exit

															100 million (100 million)	
General*	Proposals	Tract Legal	Tract Owners	Redirect	Tract Rates	Payments	Reminders	Events	Remarks	Compliance	Appraisals	Approval	Defects	Recordation	X-Ref	Images
Reports	Print															
Tract Own	ers															
Total Docume	ent Acres: 160.	000														
Show Filters	(1 of 1)	14 <4	1	25 🗸												Related Actions
Tract Number	er		Tr	ract Name			Acres		F	Resource Code					Last Title	Updated Date
									160.000 \$	S - SURFACE ONLY	(
			10													
Ownership																
Title										Total # of Unique	Title Owners:	15		Total # of Own	er Interests:	24
794 J				0 11 54		10047										
Title Interest:		Beneficial Intere	est: 1/1 (Jwnership Effe	ective Date: 03/3	1/2017										
Show Filters	(1 of 1)			25 🗸												Related Actions
	(1 of 1)		1 +> +1						1		_	_				
Owner ID	Owner Name o	r Alias	Pay Birt Status Date	th Deat te Date	th Owner e Type	ship Interest Type	Re	alationship	Numerator	Denominator	Document Class	Documen Type	t Do ID	ocument	Fraction	Decimal
	Hume o		Juius Dut	Dutt	1100	1900					61033	1,00				

General*	Proposals	Tract Legal	Tract Owners	Redirect	Tract Rates	Payments	Reminders	Events	Remarks	Compliance	Appraisals	Approval	Defects	Recordation	X-Ref	Images
Reports	Print															
Fract Rate Te	rms							Tracts								
Add Term	Copy Term R	emove Term G	enerate Payment	Term				Copy Tract	Rate							
Show Filters	(1 of 1)	14 <4 1	►> ►1	25 🗸				Show Filters	(1 of 1) 14 <4	1 >>	▶1 25 •	~			
	Start Date	End Date	Receipt Code		Billing Frequency	Total Ti Rental		Tract #		Tract Name			Acres	1	Tract Share	
A	09/01/2023	08/31/2026			0002 - ANNUAL P	1.1.1.1.1.1.1.1.1.1.1.1.1.1.1.1.1.1.1.	\$2,800.00							160.000	1	.00000000

Rates For Selected Tract

Total Tract Rentals: \$2,800.00								
Show Filters (1 of 1)	14 <4 1	b> bi	25 🗸					Add New Rate Remove Rate
Area Type	Rental Rate	Acres	Stocking Rate	AUMs or SUM	Calculation Type	Rental	Remarks	
PAS - PASTURE	0.00	160.000	0.00	0.00	L - LUMP SUM	\$2,800.00		

	Receipt Co 583 - RENT	1922	Start Date 09/01/2023		Date	to Due Date 45 - 45 DAY	Billing Freq	AL PAYMENT	Value	Own	iers Yes	Remarks			
Status	Dessist		Ctart Data	End Date	Original Due	Days Prior	Dilling From		Total Tract	Dist	ribute to	Demeshe			
Show Filters	(1 of 1)	14 <4	E> EI	25 🗸											
Hide Void	led Payments									Void/E	xpire Paym	ent Term App	oly Selected	Inflate T	ract Value
Tract Rate	Terms Oth	er Terms													
Reports	Print														
General*	Proposals	Tract Legal	Tract Owners	Redirect Tract F	Rates Payments	Reminders	Events Remarks	Compliance	Appraisals Ap	oproval	Defects	Recordation	X-Ref	Images	

Billing Statement(s) for Selected Term

Show Filters (1 of 1)	14 <4 1 by b1 25 v	(Pay	Void / Adjust Invoice Related Actions
Status	Payment Due Date	Invoice No	Contractor Id	Trust Amount Due	Balance Amount
future	09/01/2023		930C501135	\$2,800.00	\$2,800.00
future	09/01/2024		930C501135	\$2,800.00	\$2,800.00
future	09/01/2025		930C501135	\$2,800.00	\$2,800.00

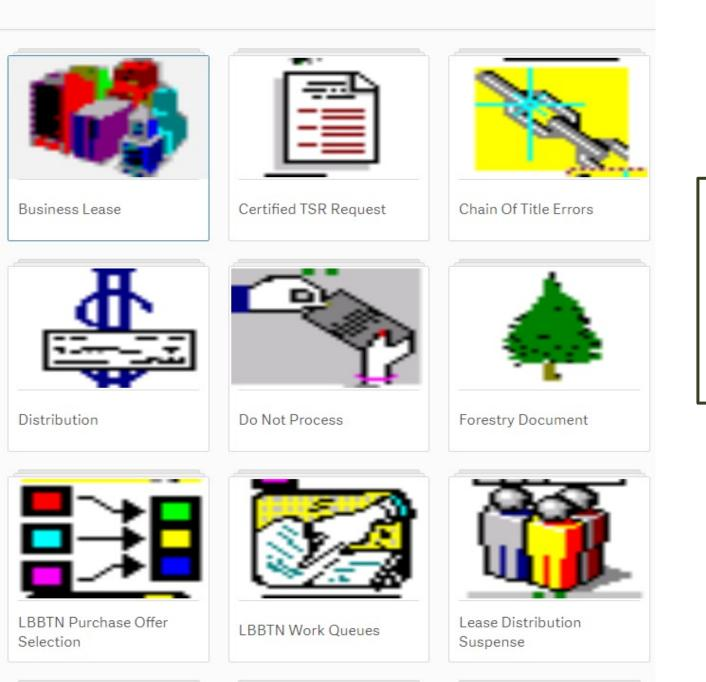
General*	Proposals	Tract Legal	Tract Owners	Redirect	Tract Rates	Payments	Reminders	Events	Remarks	Compliance	Appraisals	Approval	Defects	Recordation	X-Ref	Images	
Reports	Print																
Remarks	h. Ar																
CASH BOND IN THE AMOI FOR LEASE CHECK REC EVIDENCE C CERTIFICATI CE REVIEWE AVAIIABLE COC AB - ADD NO AD - ADVERT AG - ASSIGN AP - APPRAIS AS - ASSIGN BB - BONUS BD - BID DEF BH - BOTTOM BK - BLANKE BL - BILLING CA - COMMU CB - CASH B CD - CERTIFI CH - CHAPTE	ORD NO. OF AUTHORITY (E OF GOOD ST/ ED AND RECOM ED AND RECOM BOND ON FILE ISEMENT MENT SAL DUE MENT BOND BID POSIT M HOLE LOCATI T BOND INFORMATION NITIZATION AGI OND ICATE OF DEPO ER HOUSE	K # 00 23 THRU 8-31-20 OF OFFICERS TH ANDING ISSUED IMENDED BY IMENDED BY	O EXECUTE PAPE BY THE STATE OF		arks:		25 🗸						Edit Remarks	• •		Saug	
																Save Cancel	Exit

General*	Proposals	Tract Legal	Tract Owners	Redirect	Tract Rates	Payments	Reminders	Events	Remarks	Compliance	Appraisals	Approval	Defects	Recordation	X-Ref	Images
Reports	Print															
Images																
▶ 🕒 Li ▶ 🕒 Li ▼ 🖝 Non F	rdable Images EASE, CERT, CA EASE, CERT, CA Recordable Imag DDL DOCS															

odules	▲ > Lockbox Processing	
Acquisition & Disposal	_ 1,	
Imaging / Workflow	Check Selection Check Matching Check Posting Agency Summary	
Improvement	Office	
Invoicing / Funds / Payments	LTRO:	
Apply Funds	Area:	
LockBox Reports	Agency:	
orestry Invoices	Agency.	
ockBox Processing	Check Status	
istribution	Outstanding - On or Before 03/11/2024 New - After 03/11/2024 Rejected - Distribution i	n Suspense
anual Process		
anual Process	Others	
RAD		
	Others	
RAD uery (Invoices/Checks)	Others Process Status:	
RAD	Others Process Status: Receipt ID:	
RAD uery (Invoices/Checks) D System Invoice Queue	Others Process Status: Receipt ID: Check Record Number:	
RAD uery (Invoices/Checks) D System Invoice Queue elinquent Payments	Others Process Status: Receipt ID: Check Record Number: Contractor Name:	
RAD uery (Invoices/Checks) D System Invoice Queue elinquent Payments D Actuate Print Queue D System MRAD Queue	Others Process Status: Receipt ID: Check Record Number: Contractor Name: IIM Account: Deposit Date	
RAD uery (Invoices/Checks) D System Invoice Queue elinquent Payments D Actuate Print Queue D System MRAD Queue D Forestry Auto Generated Queue	Others Process Status: Receipt ID: Check Record Number: Contractor Name: IIM Account: Deposit Date From: Search	
RAD uery (Invoices/Checks) System Invoice Queue elinquent Payments Actuate Print Queue System MRAD Queue Forestry Auto Generated Queue Land Buy-Back for Tribal Nations	Others Process Status: Receipt ID: Check Record Number: Contractor Name: IIM Account: Deposit Date From:	
RAD uery (Invoices/Checks) D System Invoice Queue elinquent Payments D Actuate Print Queue	Others Process Status: Receipt ID: Check Record Number: Contractor Name: IIM Account: Deposit Date From: Search	

🐻 💼 TAAMS		Q Welcome JYATESFR Revision
Modules	Search	
Acquisition & Disposal		
Imaging / Workflow	Title Tract: Search Tracts	
Improvement	Search By: Search by Tract ID	
Invoicing / Funds / Payments	Search by Tract ID	
Land Buy-Back for Tribal Nations	Title Search by Owner ID *Land Area: Prefix: *Number:	Suffix:
Trust Land Consolidation	930 - OSAC Search by T/R/S	Julia
Indian Land Consolidation	Search by L/B/S	
Realty Proposal	Search by Survey/Abstract Search by Land Grant	

- Name and Address
- Osage
- Probate
- Realty Documents
- Reminders Query
- Reports
- System Maintenance
- Title Documents
- ▼ Title Tract
- Search For Record
- + Create New Record
- ► TSR Request
- NIIMS Interface
- Data Analytics



TAAMS: QLIK

QLIK IS QUICK WAY TO GENERATE REPORTS FOR YOUR DEPARTMENT.

EX: HOW MANY APPROVED BUSINESS LEASES DID WE HAVE IN FY23? QLIK CAN GENERATE THAT NUMBER FOR YOU.



NEPA TRACKING 2.0

This is a powerful tool for tribes to utilize when requesting environmental documents like categorical exclusions. It allows them to upload all documents needed for the environmental specialists and the approving official to review and approve.



Bureau Of Indian Affairs NEPA Tracking System 2.0

NEW ACTION SEARCH/EDIT REVIEW/APPROVAL REPORTS SITE ADMINISTRATION RESOURCES



Search NEPA Documents

You may enter any combination from the available selection criteria to locate existing projects. To obtain the matching list of records, click on the SEARCH button below.

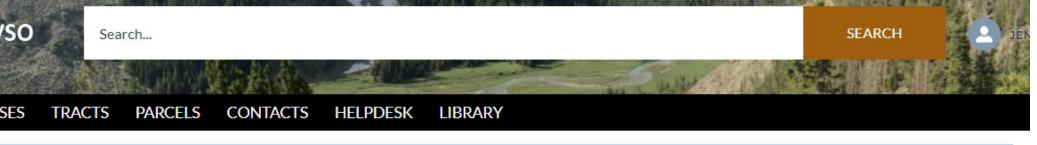
Project Name:		Region:	Eastern OK V
Agency:	(Select Agency)		
Program:	(Select Program) V	Level of NEPA Review:	Select ~
Tribe:	(Select Tribe)		~
Status:	(Select Status)	Submitter: (first name or last name)	
Record ID:		ID:	
		Search	

Search Results (148 Records)

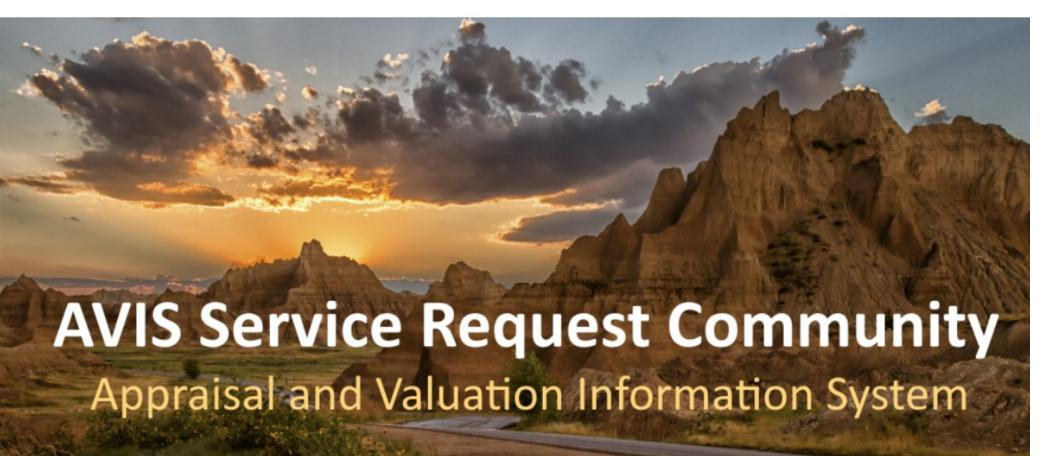
SEARCHABILITY

The Tracker has enabled us to track the processing of our environmental documents without having to call or email. Again, the tracking system is only as good as the people using it.

	(RESIDENTIAL)		SEIVICES				
57193	Hunting Lease G08-3591	Eastern OK	Real Estate Services	CatX/CEER	01/17/2024	Katie Yates Free	Pending Recommendations
57197	Hunting Lease G08-3605	Eastern OK	Real Estate Services	CatX/CEER	01/17/2024	Katie Yates Free	Approved
56933	Hunting Lease G08-3606	Eastern OK	Real Estate Services	CatX/CEER	01/03/2024	Katie Yates Free	Approved



raisal and Valuation Services Office (AVSO)



AVIS

Appraisal and Valuation Services Office (AVSO) utilizes AVIS to review third party appraisals for leasing, ROWs, FMV, etc. EXAMPLE OF AN APPRAISAL REVIEW LOG (OSAGE)

HOME CASES TRACTS PARCELS CONTACTS HELPDESK LIBRARY



24 items • Updated a few seconds ago					Q Search this list ♥ ■ C V					
	Case Numb 🗸	AVIS Project Number 🛛 🗸	Client B ∨	Bureau Request 🗸	Owner N	ame 🗸	Status	\sim	Subject 🗸 🗸	Intendec
1	00223862	G06-930-2024-00289	BIA				Assignment Complete / Re	view	2024-49953	AG Lease
2	00223795	G06-930-2024-00288	BIA				Transmit to Client		2024-49746	AG Lease
3	00223794	G06-930-2024-00287	BIA				Transmit to Client		2024-ON 21	AG Lease
4	00223793	G06-930-2024-00286	BIA				Transmit to Client		2024-50002	AG Lease
5	00222027	G06-930-2024-00285	BIA				Transmit to Client		2023-B NEW	Commer
6	00222017	G06-930-2024-00284	BIA				Transmit to Client		2024-50693	AG Lease
7	00217860	G06-930-2024-00283	BIA				Transmit to Client		2023-50580	Commer

Q&A SESSION

THANK YOU

KATIE YATES FREE

Office: (918) 287-5755

Cell: (918) 855-2241

JENNIFER.YATESFREE@BIA.GOV

